EPPING ROAD North Ryde


CONCEPT DESIGN REPORT

366-372 LANE COVE RD, 124A & 126 EPPING ROAD & 1 PAUL STREET, NORTH RYDE

DOCUMENT FOR

FRANPINA DEVELOPMENTS PTY LTD

10 FEBRUARY 2017



CLIENT

Franpina Developments Pty Ltd

CONSULTANTS

Architecture	Bates Smart
Planning	Urbis
Civil Engineering	Murdocca & Associates
Traffic	GTA Consultants

PROJECT NUMBER

S11797

BATESSMART

ARCHITECTURE INTERIOR DESIGN URBAN DESIGN STRATEGY

MELBOURNE

1 Nicholson Street Melbourne Victoria 3000 Australia T +61 3 8664 6200 F +61 3 8664 6300

SYDNEY

43 Brisbane Street Surry Hills New South Wales 2010 Australia T +61 2 8354 5100 F +61 2 8354 5199

WWW.BATESSMART.COM

DISCLAIMER

The Scheme (drawings documents information and materials) contained within this brochure have been prepared by Bates Smart Pty Ltd Architects solely for the purpose of providing information about potential schemes.

The materials should not be considered to be error free or to include all relevant information.

Nothing in this brochure in any way constitutes advice or a representation by Bates Smart nor does the transmission or sending of these materials create any contractual relationship.

Neither Bates Smart nor any of its officers, employees, agents or contractors, will be liable for any direct or indirect loss or damage you may suffer or incur arising directly or indirectly from the use of any materials from this brochure.

Bates Smart retains copyright and all present and future moral rights in all intellectual property in all the materials authored by it and in any works executed from these drawings and documents.

CONTENTS	
INTRODUCTIO	1.0
1.1 Location	
1.2 Context	• •
2.1 Massing Prin	2.0
2.2 SEPP 65 Co 2.3 Public Open	
PROPOSED C 3.1 Summary of 3.2 Building Heig	3.0
4.1 Aerial View fr 4.2 Aerial View fr 4.3 Aerial View fr	4.0
VIEWS IN CON 5.1 View from Ep 5.2 View from La 5.3 View from Ep 5.4 View from La 5.5 View from Pa	5.0
DEVELOPMEN 6.1 Proposed Pla 6.2 Proposed Co	6.0
ALTERNATIVE	7.0
7-STOREY AL	8.0
8.1 Summary of 8.2 Building Heig	
MASSING VIEV 9.1 Aerial View fr 9.2 Aerial View fr 9.3 Aerial View fr	9.0
VIEWS IN CON 10.1 View from E 10.2 View from L 10.3 View from E 10.4 View from L 10.5 View from F	10.0
DEVELOPMEN 11.1 Solar Acces 11.2 Cross-Ventil 11.3 5-Storey Alt	11.0
5-STOREY AL 5.1 Summary of 5.2 Building Heig	12.0
MASSING VIEV 13.1 Aerial View f 13.2 Aerial View 13.3 Aerial View	13.0
VIEWS IN CON 14.1 View from E 14.2 View from L 14.3 View from E 14.4 View from L 14.5 View from P	14.0
DEVELOPMEN 15.1 Solar Acces 15.2 Cross-Venti 15.3 5-Storey Alt	15.0
COMPARISON 16.1 Comparison 16.2 Shadow An 16.3 Shadow An	16.0

TS	
JCTION	04
'n	06
	07
PRINCIPLES Ig Principles	08 08
65 Compliance	10
Open Space & Vehicle Access	12
ED CONCEPT DESIGN	14
ary of Development Calculations	14
g Heights	15
GVIEWS	16
/iew from North	16
/iew from South /iew from East	17 18
I CONTEXT	19
om Epping Road Underpass, Looking East	19
rom Lane Cove Rd, looking South	20
om Epping Road / Lane Cove Road Intersection	21
om Lane Cove Road / Allengrove Crescent	22
om Paul St	22
PMENT SUMMARY Sed Plans	24 24
sed Concept Design	24
ATIVE DENSITY OPTIONS	27
	28
ary of Development Calculations	28
g Heights	29
G VIEWS	30
/iew from North	30
View from South	31
View from East	32
I CONTEXT from Epping Road Underpass, Looking East	33 33
from Lane Cove Rd, looking South	34
from Epping Road / Lane Cove Road Intersection	35
from Lane Cove Road / Allengrove Crescent	36
from Paul St	37
PMENT SUMMARY	38
Access	38
s-Ventilation rey Alternative Summary	38 39
	40
ary of Development Calculations	40
g Heights	41
G VIEWS	42
View from North	42
View from South	43
View from East	44
I CONTEXT	45 45
from Epping Road Underpass, Looking East from Lane Cove Rd, looking South	40 46
from Epping Road / Lane Cove Road Intersection	47
from Lane Cove Road / Allengrove Crescent	48
from Paul St	49
PMENT SUMMARY	50
Access	51
s-Ventilation rey Alternative Summary	51 52
	53
parison of Alternatives Summary	5 3
ow Analysis 9:00 AM - 12:00 PM	54
ow Analysis 1:00 PM - 3:00 PM	55

1.0 INTRODUCTION

Our aim is to create a landmark residential precinct befitting of site and context.

The Concept Design establishes an excellent degree of amenity to all apartments, including abundant sunlight and cross-ventilation, and generous separation between buildings.

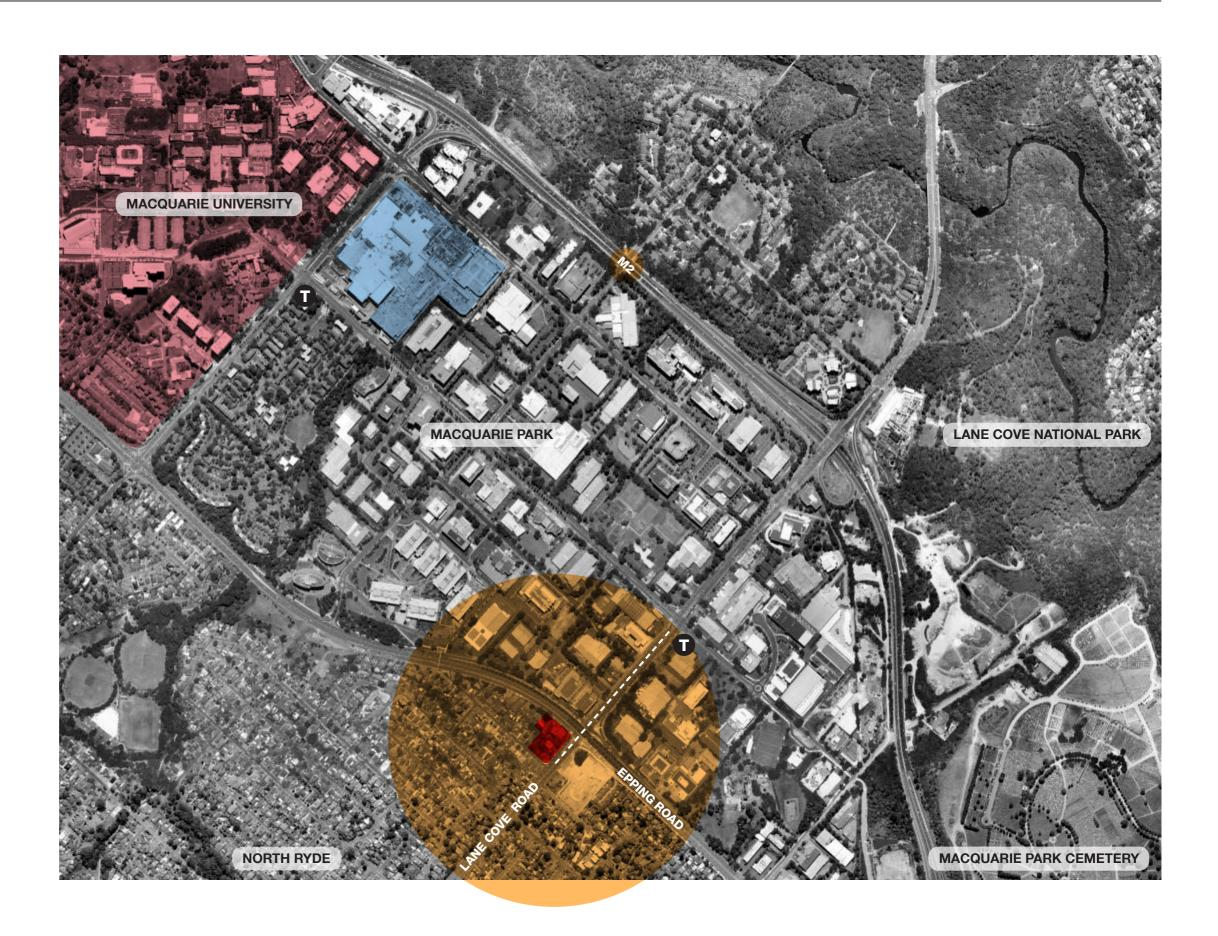
The existing residential context has been carefully considered in forming the Concept Design, and the proposed village of buildings responds sensitively to surroundings in terms of height, setbacks, public open space and pedestrian connectivity.



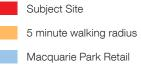




1.1 Site location



6




Macquarie University



Upper - Macquarie University Station Lower - Macquarie Park Station



1.2 SITE CONTEXT









1/ Lane Cove Road


2/ Lane Cove Road

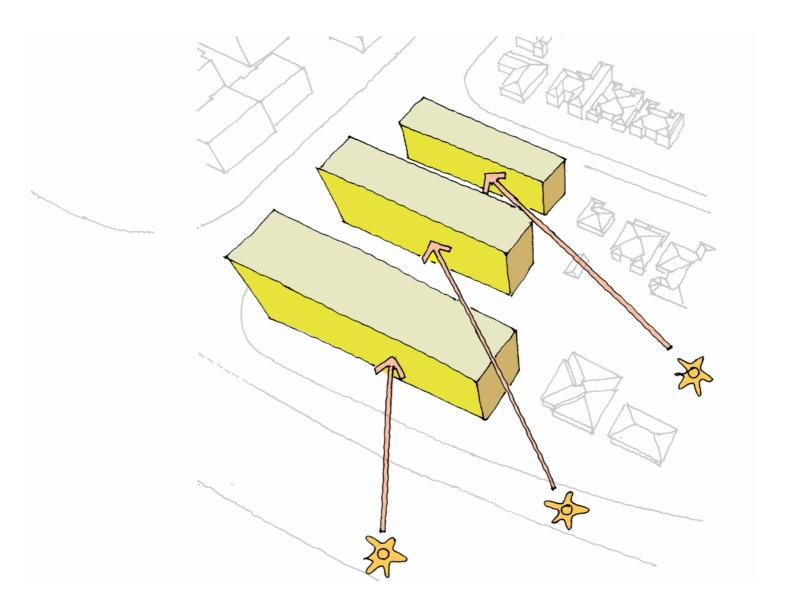
3/ Epping Road



EXISTING MEDICAL CENTRE

4/ Paul Street

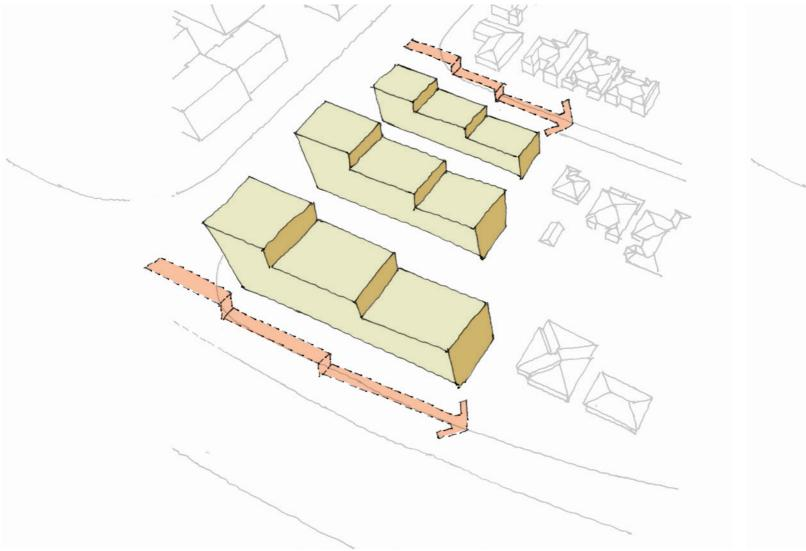


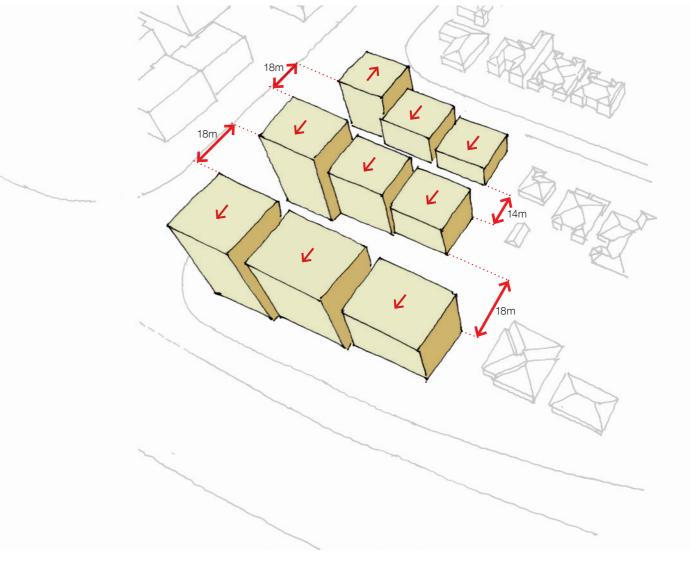


1/ The arrangement of three linear forms maximises opportunities for northern sunlight to reach apartments, and improves provision of natural ventilation

BATESSMART_T

EPPING ROAD, NORTH RYDE



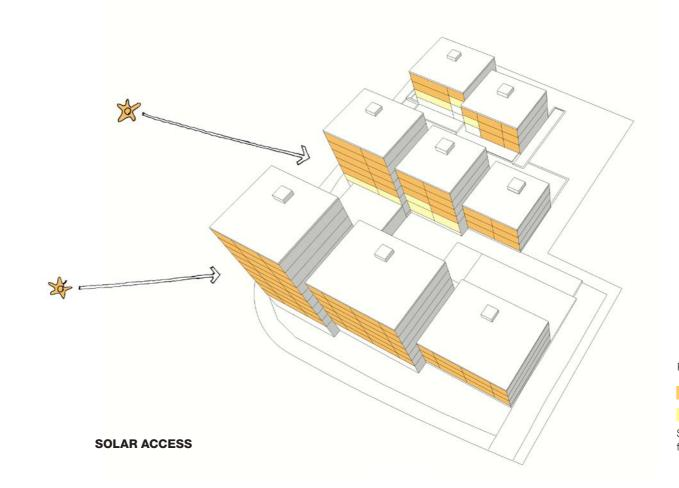


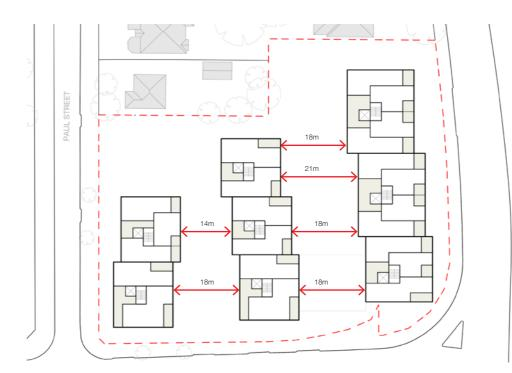
2/ Each linear building form steps down from the Epping Road Lane Cove Road intersection, transitioning to a scale compatible with the neighbouring context

3/ Building masses have been moved north & south to create a 'village' of forms, while accommodating separation requirements for visual privacy, solar access and landscaping

2.2 DESIGN PRINCIPLES SEPP 65 Compliance







BUILDING SEPARATION

BATESSMART,

Proposed Concept Design

More than 3 hours of solar access: 89% (96 / 108)

More than 2 hours of solar access: 96% (104 / 108)

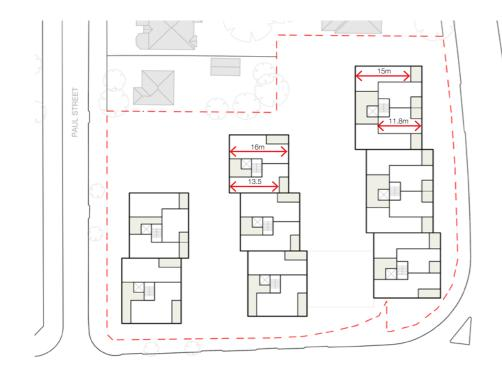
Solar access calculated at June 21, to a minimum of 1sqm of direct sunlight for living room windows, based on anticipated typical apartment plans.

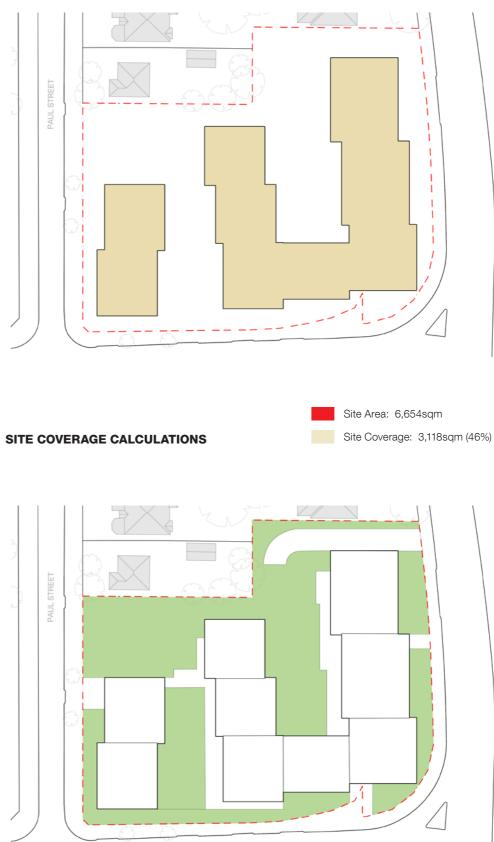


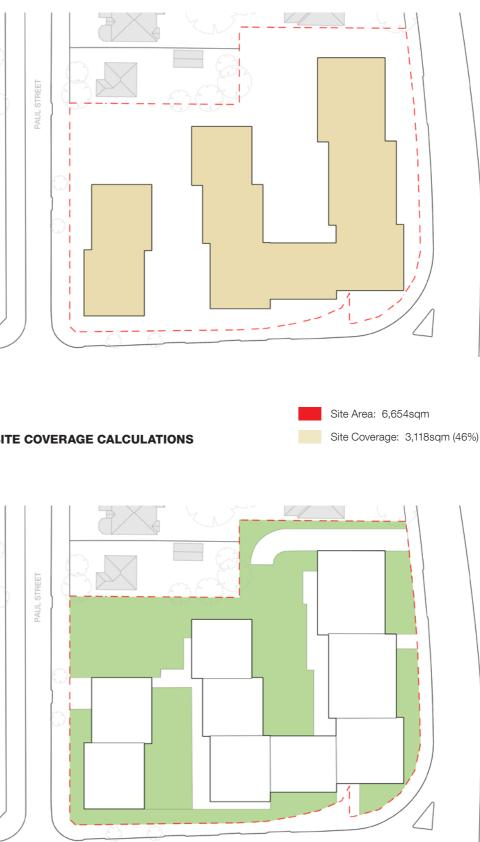
Proposed Concept Design

CROSS-VENTILATION

Apartments with cross ventilation: 72% (78 / 108)







APARTMENT DEPTHS

PERVIOUS AREA CALCULATIONS





2.3 PUBLIC OPEN SPACE & VEHICLE ACCESS

The concept design includes public open space fronting Paul Street with an area of approximately 415 square metres, for use by local residents.

The public space would serve as the entry point to a through-site pedestrian link, providing connectivity through the site from Paul Street towards Epping Road and the Macquarie Park precinct beyond.

The adjacent building envelopes have been modified to increase setbacks and landscaped area. The buffer zones of deep soil planting assist in providing visual privacy between the apartment buildings, public open space, and neighbouring residences.

Primary vehicle access is from the Epping Road entry ramp, and secondary access (typically nonresidential) is from Paul Street. This proposal has been agreed to in principle by Roads & Maritime Services.

1 Bedroom Apartment

2 Bedroom Apartment

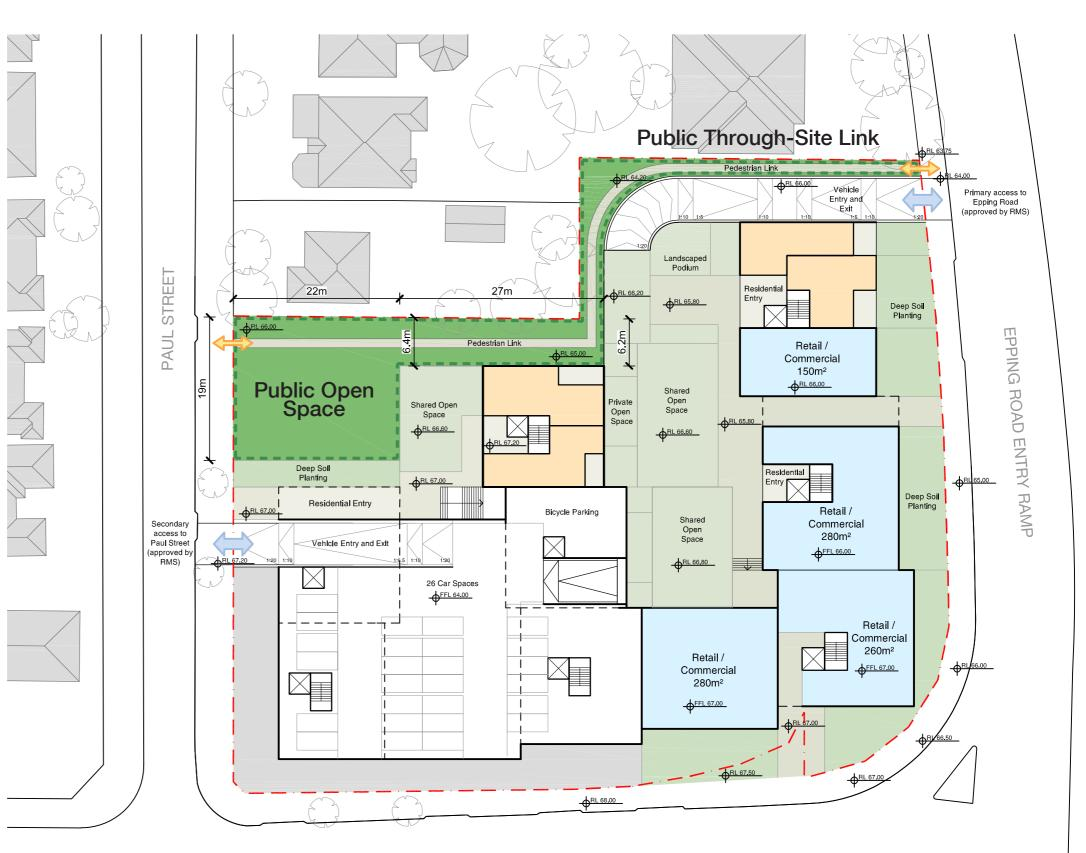
3 Bedroom Apartment

 $\overline{}$

1:500

Retail / Commercial / Medical Uses

Landscape Space - On Podium Landscape Space - Deep Soil



LANE COVE ROAD

Lower Ground Floor Plan **Proposal**



Aerial View of Public Open Space Proposed Concept Design

3.1 Proposed Concept design

SUMMARY OF DEVELOPMENT CALCULATIONS

Site Area	6,654 m ²
Floor Space	
Residential GFA	8,746 m ²
Non-resi GFA	1,210 m ²
Total GFA	9,956 m²
FSR	1.50 : 1
Height	
Max. storeys	10
Tallest envelope	36.6 m
Dwellings	
Apartments	108
Solar access	
3+ hours	89%
2+ hours	96%
Cross-ventilation	72%
Building separation	14-21m
Carparking	

189

Total Spaces



Aerial View from West Proposed Concept Design

3.2 **BUILDING HEIGHTS** PROPOSED **CONCEPT DESIGN**



Indicative Massing Plan Proposed Concept Design



4.1 Massing view



Aerial View from North
Proposed Concept Design

4.2 Massing view



Aerial View from South
Proposed Concept Design

4.3 Massing view



Aerial View from East Proposed Concept Design

5.1 VIEWS IN CONTEXT



View from Epping Road Underpass, looking East **Proposed Concept Design**

5.2 VIEWS IN CONTEXT



View from Lane Cove Road, looking South **Proposed Concept Design**

5.3 VIEWS IN CONTEXT



View from Epping Road / Lane Cove Road Intersection Proposed Concept Design

5.4 VIEWS IN CONTEXT



View from Lane Cove Road / Allengrove Crescent **Proposed Concept Design**



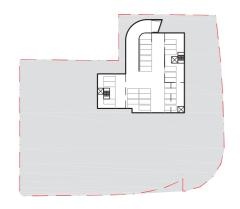


5.5 VIEWS IN CONTEXT

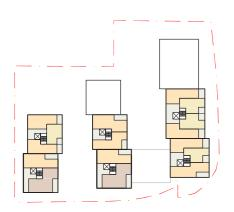


View from Paul Street
Proposed Concept Design

6.1 **PROPOSED PLANS**

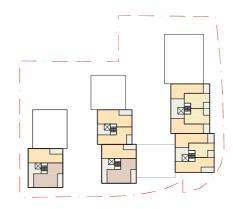


Basement 2

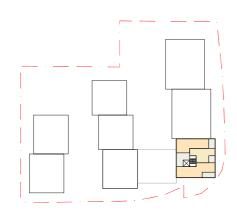


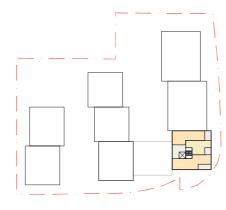


Basement 1



Level 3

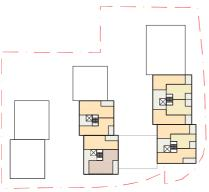




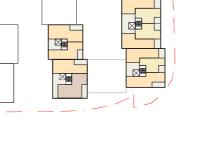


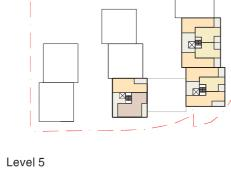


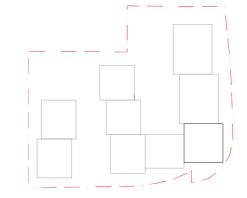
Lower Ground



Level 4



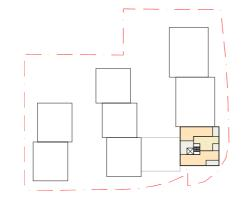




Level 7

Level 2

Level 8



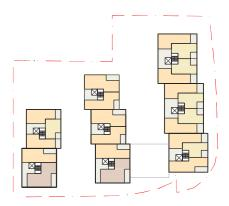
Level 9

Level 10

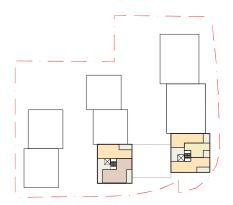


Upper Ground

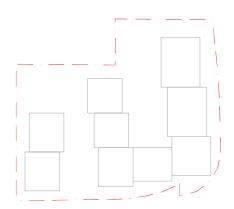
BATESSMART,



Level 1



Level 6



Level 11

6.2 DEVELOPMENT SUMMARY PROPOSED CONCEPT DESIGN

SUMMARY OF INDICATIVE PROPOSAL PROPOSED CONCEPT DESIGN			
Apartment Type	No.	Mix	
1 Bedroom	38	35%	
2 Bedroom	59	55%	
3 Bedroom	11	10%	
Total No. of Apartments	108		
No. of Car Spaces Provided	189		
Residential GFA	8,746 m²	1.31 :1	
Non-Residential GFA	1210 m²	0.18 :1	
Total GFA	9,956 m²		
Site Area	6,654 m²		
Floor Space Ratio		1.50 :1	
Number of Storeys	10		
Use	No.	Height per storey	
Commercial	1	5.6 m	
Residential	9	3.1 m	
Roof / lift overrun		1.8 m	
Cross fall of site at tallest building		1.3 m	
Maximum Height		36.6 m	



7.0 Alternative Density options

Two alternative density options have been included in this report for comparison with the preferred Concept Design. The FSR and maximum building heights of each alternative are in accordance with the Department of Planning and Environmental Gateway Determination conditions, namely a 7 storey maximum height with FSR of 1.35:1, and 5 storey maximum height with an FSR of 1.20:1.

The characteristics of the alternative density options are addressed in the following sections of the report, including:

/ Overall massing of the built form envelope / appearance when viewed from surrounding vantage points

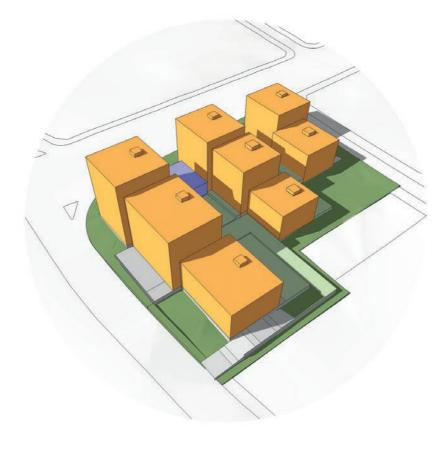
- / solar access to apartments
- / Cross ventilation to apartments
- / Overshadowing impacts on adjacent properties.

In each of the alternative options, the plan arrangement and building separation have been maintained as per the preferred Concept Design. The reduction in maximum height to 7 and 5 storeys, in conjunction with reduced FSR, has necessitated the redistribution of building heights across the site. As a result, the two alternative options include increased heights for some of the lower building volumes, as follows:

/ In the 7-storey alternative, the building volume at the corner of Paul Street and Lane Cove Road has increased in height by one storey.

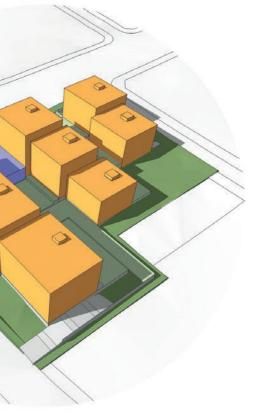
/ In the 5-storey alternative, the building volume at the northern corner, adjacent to the Epping Road vehicle entry, has increased in height by one storey.

The original massing strategy of a gradual height transition across the site has been maintained.



7-storey Alternative

Maximum height: 7 storeys FSR: 1.35:1 5-: Maxi



5-storey Alternative

Maximum height: 5 storeys FSR: 1.20:1

8.1 7-Storey Alternative

SUMMARY OF DEVELOPMENT CALCULATIONS

Site Area	6,654 m ²
Floor Space Residential GFA	7,770 m ²
Non-resi GFA Total GFA	1,210 m² 8,981 m²
FSR	1.35 : 1
Height	
Max. storeys	7
Tallest envelope	27.3 m
Dwellings	
Apartments	95
Solar access	
3+ hours	92%
2+ hours	96%
Cross-ventilation	75%
Building separation Carparking	14-21m
Total Spaces	175



Aerial View from West 7 Storey Alternative

8.2 BUILDING HEIGHTS **7-STOREY** IVE FRNA ALI



Indicative Massing Plan **7 Storey Alternative**



9.1 Massing view



Aerial View from North 7 Storey Alternative



9.2 Massing view



Aerial View from South **7 Storey Alternative**

9.3 Massing view



Aerial View from East **7 Storey Alternative**

10.1 VIEWS IN CONTEXT



View from Epping Road Underpass, looking East **7 Storey Alternative**



10.2 VIEWS IN CONTEXT



View from Lane Cove Road, looking South **7 Storey Alternative**

10.3 VIEWS IN CONTEXT



View from Epping Road / Lane Cove Road Intersection **7 Storey Alternative**

10.4 VIEWS IN CONTEXT



View from Lane Cove Road / Allengrove Crescent 7 Storey Alternative

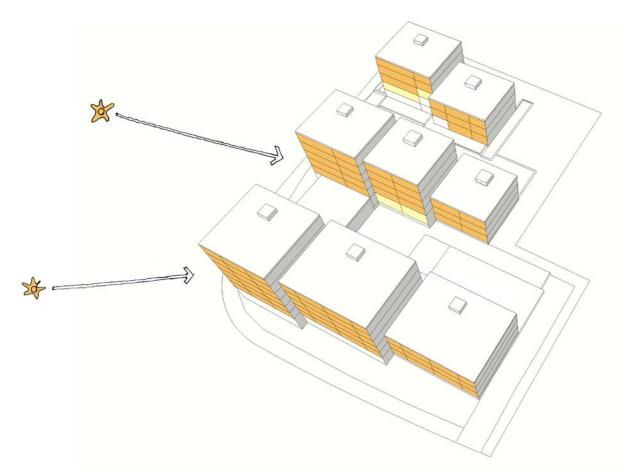


10.5 VIEWS IN CONTEXT



View from Paul Street 7 Storey Alternative

11.1 Solar Access 7-Storey Alternative



SOLAR ACCESS

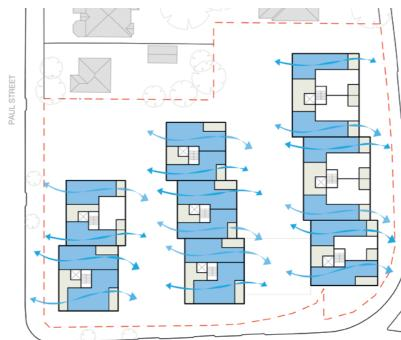
7-Storey Alternative

More than 3 hours of solar access: 92% (87 / 95)

More than 2 hours of solar access: 96% (91 / 95)

Solar access calculated at June 21, to a minimum of 1sqm of direct sunlight for living room windows, based on anticipated typical apartment plans.

11.2 CROSS VENTILATION 7-Storey Alternative



CROSS-VENTILATION

7-Storey Alternative

Apartments with cross ventilation: 75% (72 / 95)



11.3 DEVELOPMENT SUMMARY 7-Storey Alternative

SUMMARY OF INDICATIVE PROPOSAL 7-STOREY ALTERNATIVE		
Apartment Type	No.	Mix
1 Bedroom	33	35%
2 Bedroom	52	55%
3 Bedroom	10	10%
Total No. of Apartments	95	
No. of Car Spaces Provided	175	
Residential GFA	7,770 m²	1.17 :1
Non-Residential GFA	1210 m²	0.18 :1
Total GFA	8,981 m²	
Site Area	6,654 m²	
Floor Space Ratio		1.35 :1
Number of Storeys	7	
Use	No.	Height per storey
Commercial	1	5.6 m
Residential	6	3.1 m
Roof / lift overrun		1.8 m
Cross fall of site at tallest building		1.3 m
Maximum Height		27.3 m

12.1 5-Storey Alternative

SUMMARY OF DEVELOPMENT CALCULATIONS

Site Area	6,654 m ²
Floor Space	
Residential GFA	6,758 m ²
Non-resi GFA	1,210 m ²
Total GFA	7,969 m ²
FSR	1.20 : 1
Height	
Max. storeys	7
Tallest envelope	21.1 m

Dwellings

Apartments	83
Solar access	
3+ hours	93%
2+ hours	98%
Cross-ventilation	72%
Building separation	14-21m

162

Carparking

Total Spaces



Aerial View from West **5 Storey Alternative**

12.2 BUILDING HEIGHTS **5-STOREY ALTERNATIVE**



Indicative Massing Plan **5 Storey Alternative**



13.1 Massing view



Aerial View from North **5 Storey Alternative**

13.2 Massing view



Aerial View from South **5 Storey Alternative**

13.3 Massing view



Aerial View from East **5 Storey Alternative**

14.1 VIEWS IN CONTEXT



View from Epping Road Underpass, looking East **5 Storey Alternative**



14.2 VIEWS IN CONTEXT



View from Lane Cove Road, looking South **5 Storey Alternative**

14.3 VIEWS IN CONTEXT



View from Epping Road / Lane Cove Road Intersection **5 Storey Alternative**

14.4 VIEWS IN CONTEXT



View from Lane Cove Road / Allengrove Crescent **5 Storey Alternative**

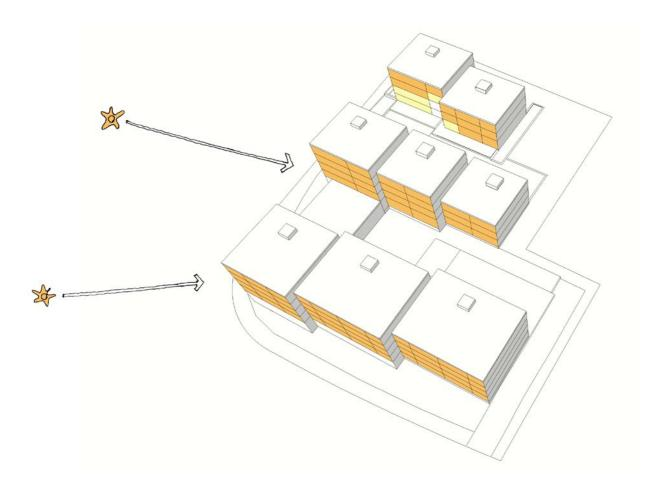


14.5 VIEWS IN CONTEXT



View from Paul Street **5 Storey Alternative**

15.1 Solar Access 5-Storey Alternative



SOLAR ACCESS

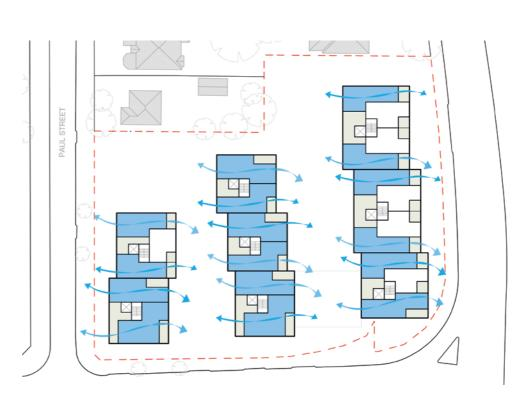
5-Storey Alternative

More than 3 hours of solar access: 93% (77 / 83)

More than 2 hours of solar access: 98% (81 / 83)

Solar access calculated at June 21, to a minimum of 1sqm of direct sunlight for living room windows, based on anticipated typical apartment plans.

15.2 CROSS VENTILATION 5-STOREY ALTERNATIVE



CROSS-VENTILATION

5-Storey Alternative

Apartments with cross ventilation: 72% (60 / 83)

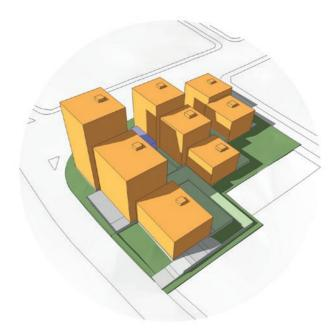


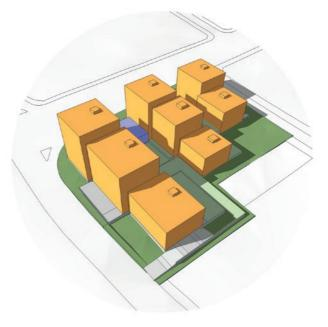
15.3 DEVELOPMENT SUMMARY 5-STOREY ALTERNATIVE

Apartment Type No. 1 Bedroom 29 2 Bedroom 46 3 Bedroom 8 Total No. of Apartments 83 No. of Car Spaces Provided 162 Residential GFA Non-Residential GFA 6,758 m² Total GFA 7,969 m² Site Area 6,654 m² Floor Space Ratio 5 Use No. Commercial 1 Residential 4	
1 Bedroom 29 2 Bedroom 46 3 Bedroom 8 Total No. of Apartments 83 No. of Car Spaces Provided 162 Residential GFA 6,758 m² Non-Residential GFA 1210 m² Total GFA 7,969 m² Site Area 6,654 m² Floor Space Ratio 5 Use No. Commercial 1	Mix
3 Bedroom 8 3 Bedroom 8 Total No. of Apartments 83 No. of Car Spaces Provided 162 Residential GFA 6,758 m ² Non-Residential GFA 1210 m ² Total GFA 7,969 m ² Site Area 6,654 m ² Site Area 6,654 m ² Site Area 6,654 m ² I Use No. Commercial 1	35%
Total No. of Apartments 83 No. of Car Spaces Provided 162 Residential GFA 6,758 m² Non-Residential GFA 1210 m² Total GFA 7,969 m² Site Area 6,654 m² Floor Space Ratio 5 Use No. Commercial 1	55%
No. of Car Spaces Provided 162 Residential GFA 6,758 m² Non-Residential GFA 1210 m² Total GFA 7,969 m² Site Area 6,654 m² Floor Space Ratio 5 Use No. Commercial 1	10%
Residential GFA 6,758 m² Non-Residential GFA 1210 m² Total GFA 7,969 m² Site Area 6,654 m² Floor Space Ratio 1 Number of Storeys 5 Use No. Commercial 1	
Non-Residential GFA 1210 m² Total GFA 7,969 m² Site Area 6,654 m² Floor Space Ratio 1 Number of Storeys 5 Use No. Commercial 1	
Total GFA 7,969 m² Site Area 6,654 m² Floor Space Ratio Number of Storeys 5 Use No. Commercial 1	² 1.02 :1
Site Area 6,654 m² Floor Space Ratio Number of Storeys 5 Use No. Commercial 1	² 0.18 :1
Floor Space Ratio Number of Storeys 5 Use No. Commercial 1	2
Number of Storeys5UseNo.Commercial1	2
Use No. Commercial 1	1.20 :1
Commercial 1	
	Height per storey
Residential 4	5.6 m
	3.1 m
Roof / lift overrun	1.8 m
Cross fall of site at tallest building	1.3 m
Maximum Height	21.1 m



16.1 Comparison of Alternatives





PROPOSED CONCEPT DESIGN

Floor Space

Residential GFA	8,746 m ²
Non-resi GFA	1,210 m ²
Total GFA	9,956 m ²
FSR	1.50 : 1

Height

Max. storeys 10 Tallest envelope 36.6 m

Dwellings

Apartments108Solar access96%Cross-ventilation72%

Building separation 14-21m

Carparking Total Spaces

189

7-STOREY ALTERNATIVE

Floor Space

Residential GFA	7,770 m ²
Non-resi GFA	1,210 m ²
Total GFA	8,981 m²
FSR	1.35 : 1

Height

Max. storeys	7
Tallest envelope	27.3 m

Dwellings

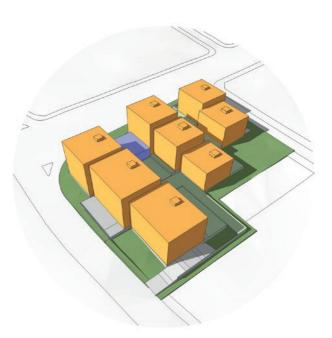
Apartments95Solar access96%Cross-ventilation75%

Building separation 14-21m

Carparking Total Spaces

175





5-STOREY ALTERNATIVE

Floor Space

Residential GFA	6,758 m ²
Non-resi GFA	1,210 m ²
Total GFA	7,969 m²
FSR	1.20 : 1

Height

Max. storeys	5
Tallest envelope	21.1 m

Dwellings

Apartments	83
Solar access	98%
Cross-ventilation	72%

Building separation 14-21m

Carparking

Total Spaces	162
--------------	-----


16.2 SHADOW ANALYSIS







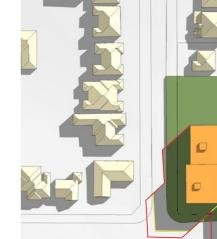
11:00 AM













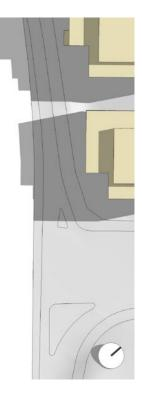
Key

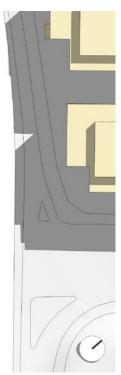
- Proposed Concept Design
- 7-Storey Alternative
- 5-Storey Alternative

Shadows at June 21st (midwinter)



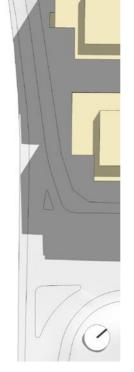






16.3 Shadow Analysis







2:00 PM



Key

- Proposed Concept Design
- 7-Storey Alternative
- 5-Storey Alternative

Shadows at June 21st (midwinter)

